SURVEY UNIT, MINISTRY OF HOUSING AND ENVIRONMENT Ameenee Magu, Maafannu, Male', 20392, Maldives. Office (PABX): +(960) 3004300, Fax: +(960) 3004301 Email: survey@mhe.gov.mv Web: www.mhe.gov.mv	
CONTROL POINT DETAILS	Station Number PSM - 5118
Coord	linate Information
Geodetic	Grid
WGS 84	UTM Zone 43
Lat: 4° 19' 39.9936"	E 344350.3920
Long: 73° 35' 50.5782"	N478502.1950
Ellp Height: -85.89	Orth Height: +1.402
Date: 25 May 2012	

Monument description & method of survey:

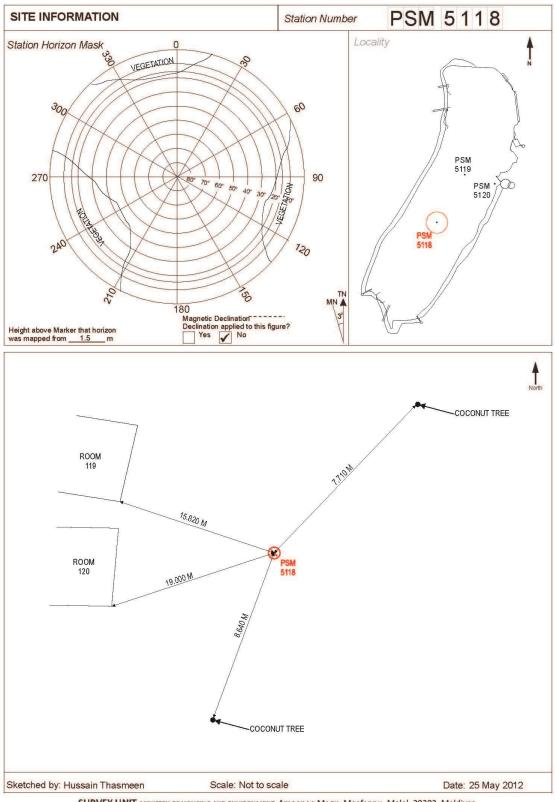
- Monument Type A with reference to rural area used as mentioned in the guide line.
- Control stations were fixed using primary closed loop traverse around the island. -
- This station was fixed by GPS.

General site condition & access: Station was fixed in open areas with minimum amount of vegetation and obstacles.

Owner: FOUR SEASONS MALDIVES, KUDA HURAA, KAAFU ATOLL:







SURVEY UNIT, MINISTRY OF HOUSING AND ENVIRONMENT, AMEENEE Magu, Maafannu, Male', 20392, Maldives, Office (PABX): +(960) 3004300, Fax: +(960) 3004301, Email: <u>survey@mhe.gov.mv</u>, Web: <u>www.mhe.gov.mv</u>




SURVEY UNIT, MINISTRY OF HOUSING AND ENVIRONMENT meenee Magu, Maafannu, Male', 20392, Maldives. Iffice (PABX): +(960) 3004300, Fax: +(960) 3004301 mail: survey@mhe.gov.mv Veb: www.mhe.gov.mv	
CONTROL POINT DETAILS	Station Number PSM - 5119
Coord	linate Information
Geodetic	Grid
WGS 84	UTM Zone 43
Lat: 4° 19' 42.9492"	E 344403.4130
Long: 73° 35' 52.2918"	N478592.9370
Ellp Height: -88.80	Orth Height: +1.407
Date: 25 May 2012	

Monument description & method of survey:

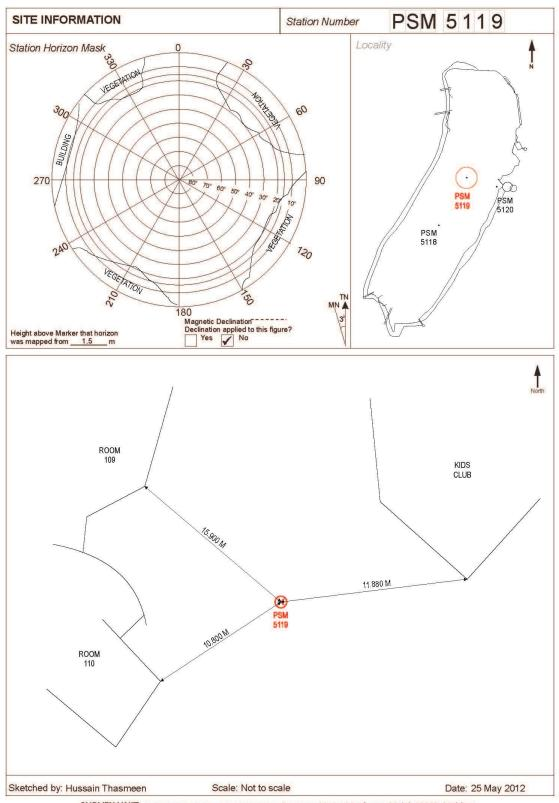
- Monument Type A with reference to rural area used as mentioned in the guide line.
- Control stations were fixed using primary closed loop traverse around the island. -
- This is a reference station.

General site condition & access: Station was fixed in open areas with minimum amount of vegetation and obstacles.

Owner: FOUR SEASONS MALDIVES, KUDA HURAA, KAAFU ATOLL:







SURVEY UNIT, MINISTRY OF HOUSING AND ENVIRONMENT, AMEENEE Magu, Maafannu, Male', 20392, Maldives, Office (PABX): +(960) 3004300, Fax: +(960) 3004301, Email: <u>survey@mhe.gov.mv</u>, Web: <u>www.mhe.gov.mv</u>



GURVEY UNIT, /INISTRY OF HOUSING AND ENVIRONMENT .meenee Magu, Maafannu, Male', 20392, Maldives. .ffice (PABX): +(960) 3004300, Fax: +(960) 3004301 mail: survey@mhe.gov.mv Veb: www.mhe.gov.mv	
CONTROL POINT DETAILS	Station Number PSM - 5120
Coord	dinate Information
Geodetic	Grid
WGS 84	UTM Zone 43
Lat: 4° 19' 42.3906"	E 344460.4490
Long: 73° 35' 54.1422"	N478575.6180
Ellp Height: -91.29	Orth Height: +1.307
Date: 25 May 2012	

Monument description & method of survey:

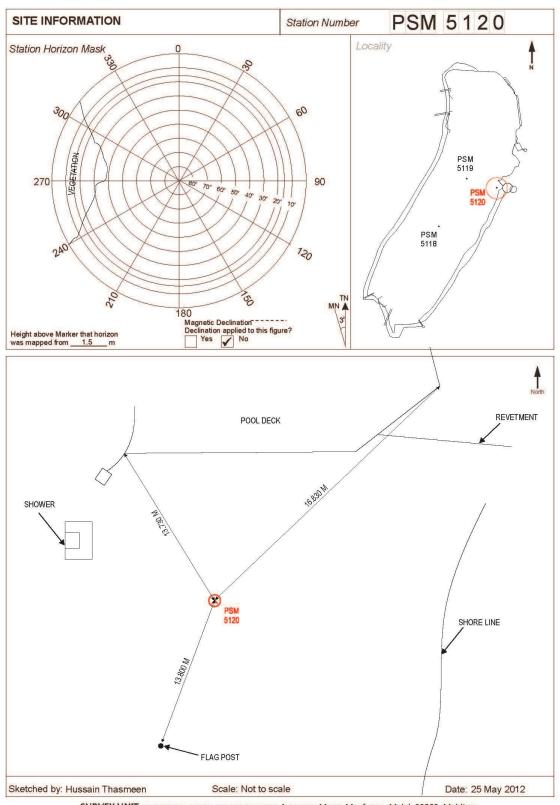
- Monument Type A with reference to rural area used as mentioned in the guide line.
- Control stations were fixed using primary closed loop traverse around the island. -
- This is a reference station.

General site condition & access: Station was fixed in open areas with minimum amount of vegetation and obstacles.

Owner :FOUR SEASONS MALDIVES, KUDA HURAA, KAAFU ATOLL







SURVEY UNIT, MINISTRY OF HOUSING AND ENVIRONMENT, AMEENEE Magu, Maafannu, Male', 20392, Maldives, Office (PABX): +(960) 3004300, Fax: +(960) 3004301, Email: survey@mhe.gov.mv, Web: www.mhe.gov.mv

